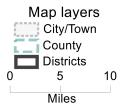


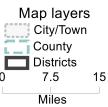


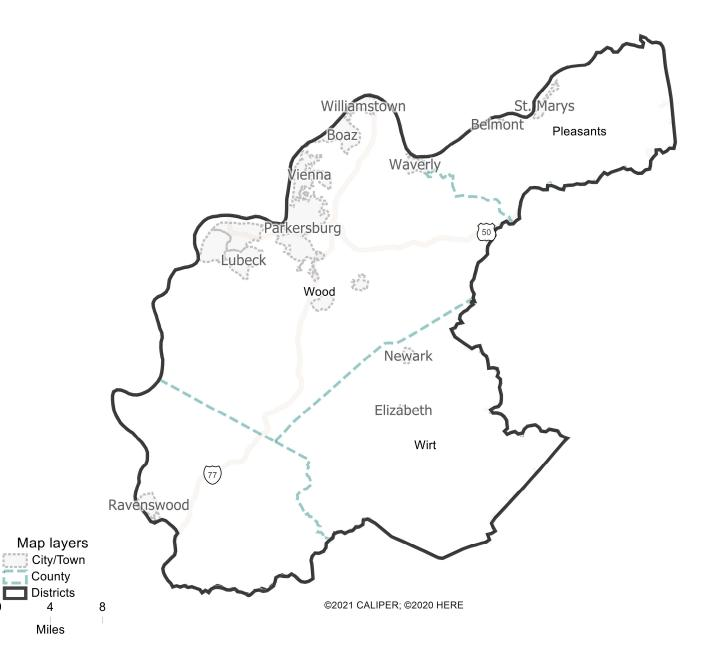
Field	Value
District	1
Population	102984
Deviation	-2,529
% Deviation	-2.4%



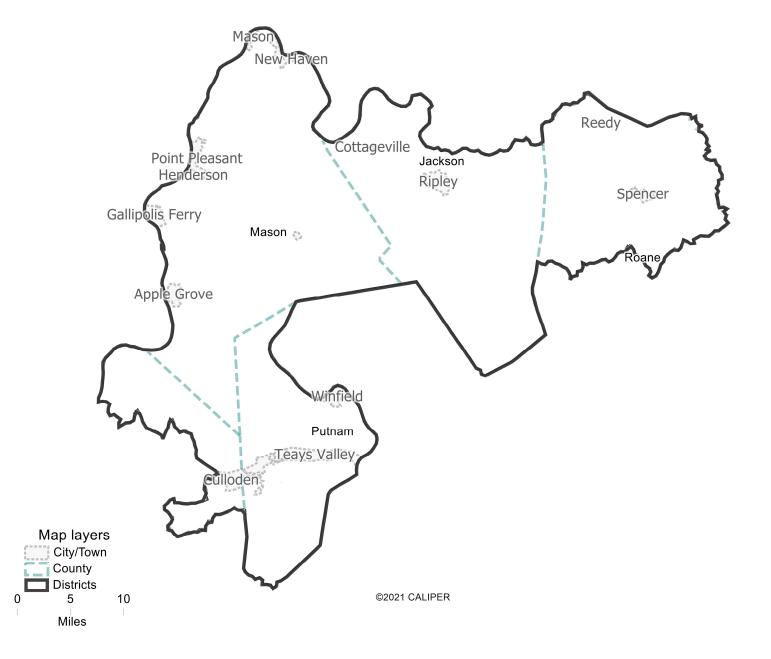


Field	Value
District	2
Population	100614
Deviation	-4,899
% Deviation	-4.64%



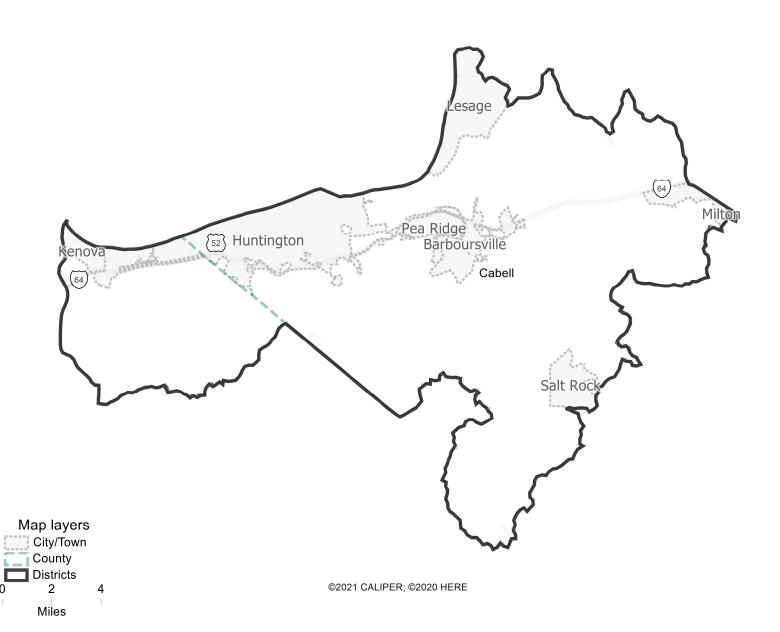


Field	Value
District	3
Population	105968
Deviation	455
% Deviation	0.43%

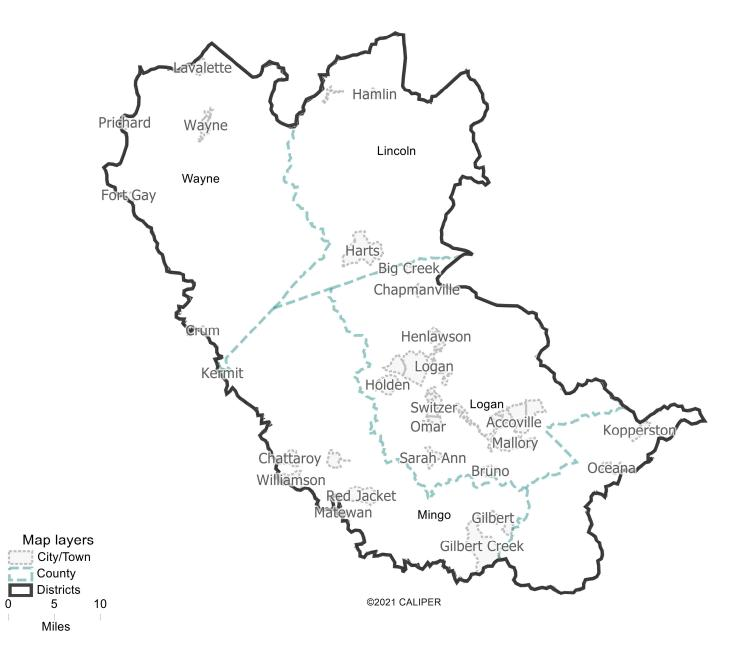


Field	Value
District	4
Population	100266
Deviation	-5,247
% Deviation	-4.97%

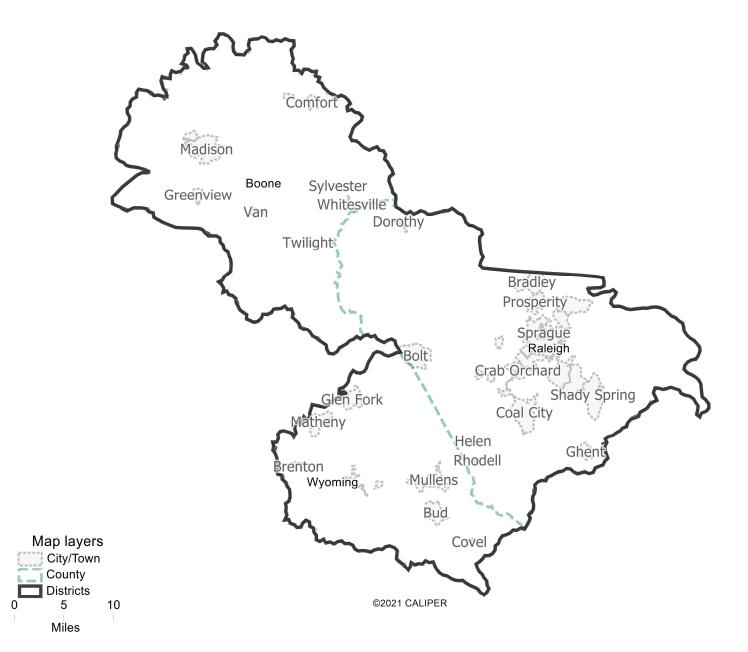
District: 5



Value	Field
5	District
105432	Population
-81	Deviation
-0.08%	% Deviation

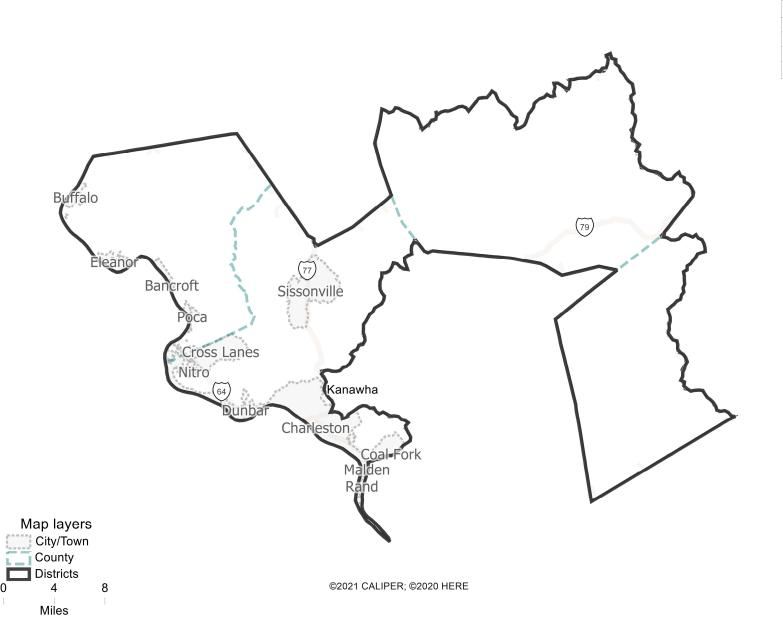


Value	Field
6	District
103380	Population
-2,133	Deviation
-2.02%	% Deviation



Value	Field
7	District
109026	Population
3,513	Deviation
3.33%	% Deviation

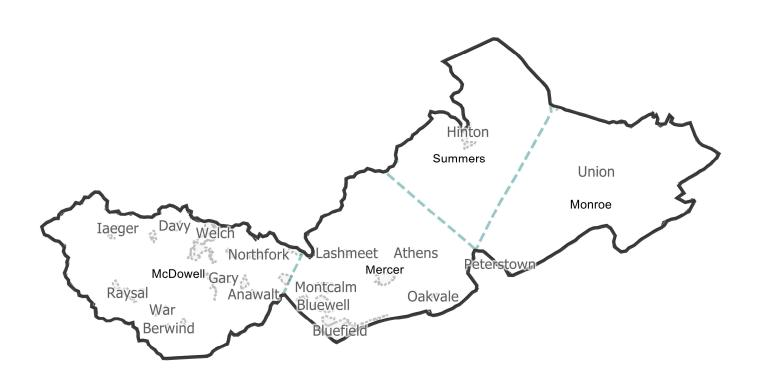
District: 8



Field	Value
District	8
Population	108340
Deviation	2,827
% Deviation	2.68%

District: 9

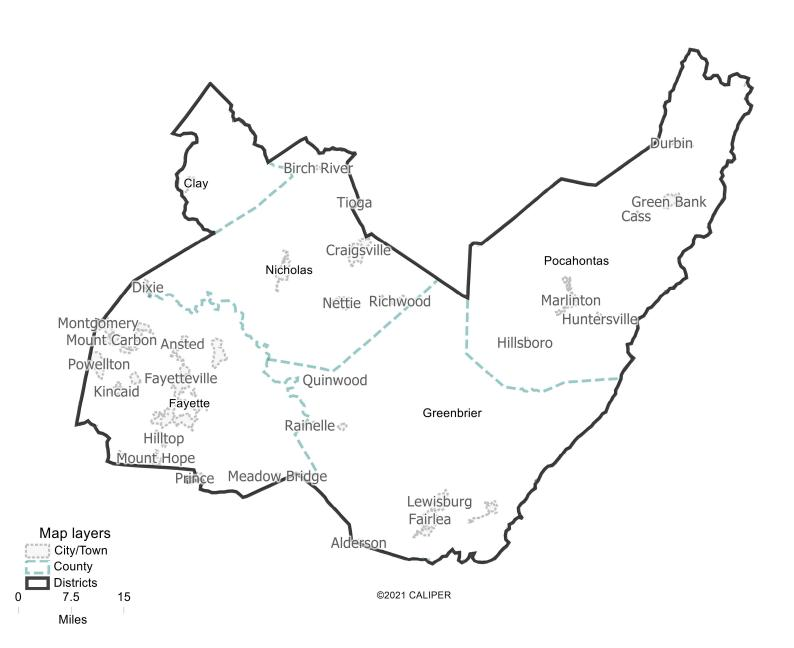
Field	Value
District	9
Population	103110
Deviation	-2,403
% Deviation	-2.28%





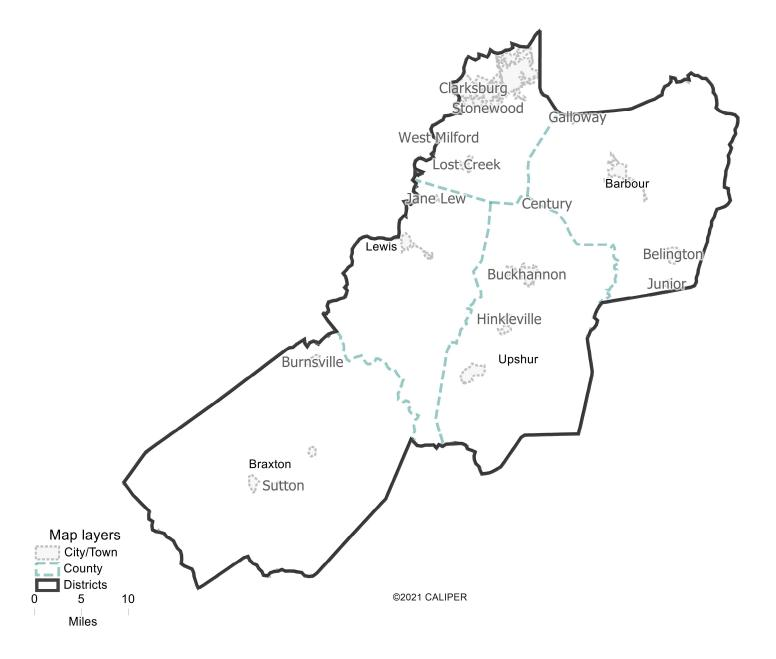
©2021 CALIPER

District: 10



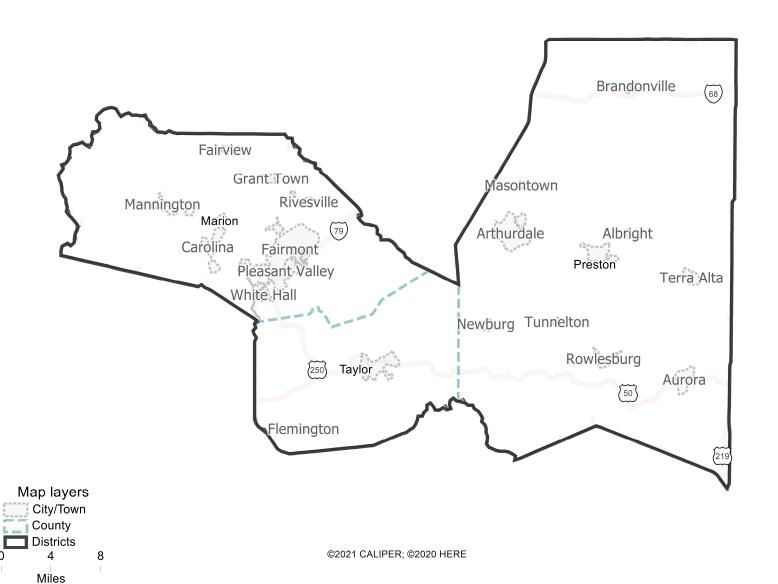
Field	Value
District	10
Population	109272
Deviation	3,759
% Deviation	3.56%

District: 11



Field	Value
District	11
Population	108398
Deviation	2,885
% Deviation	2.73%

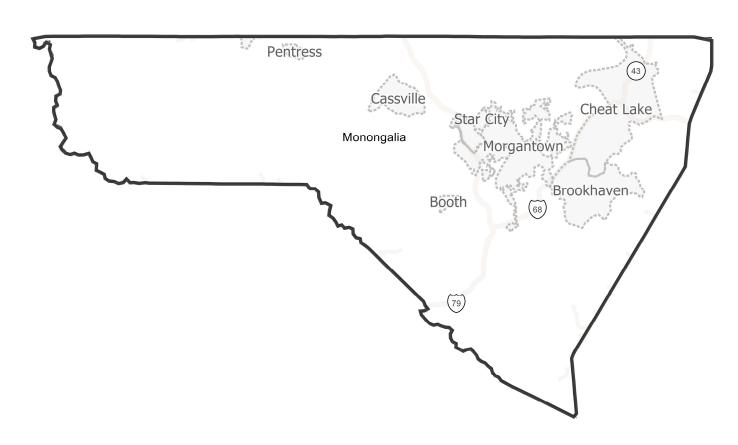
District: 12



Field	Value
District	12
Population	107126
Deviation	1,613
% Deviation	1.53%

District: 13

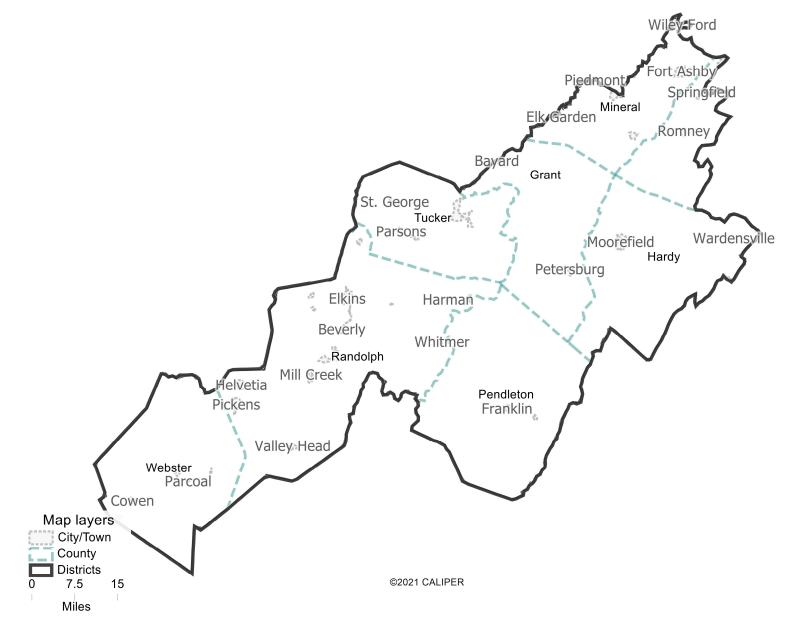
Field	Value
District	13
Population	105822
Deviation	309
% Deviation	0.29%





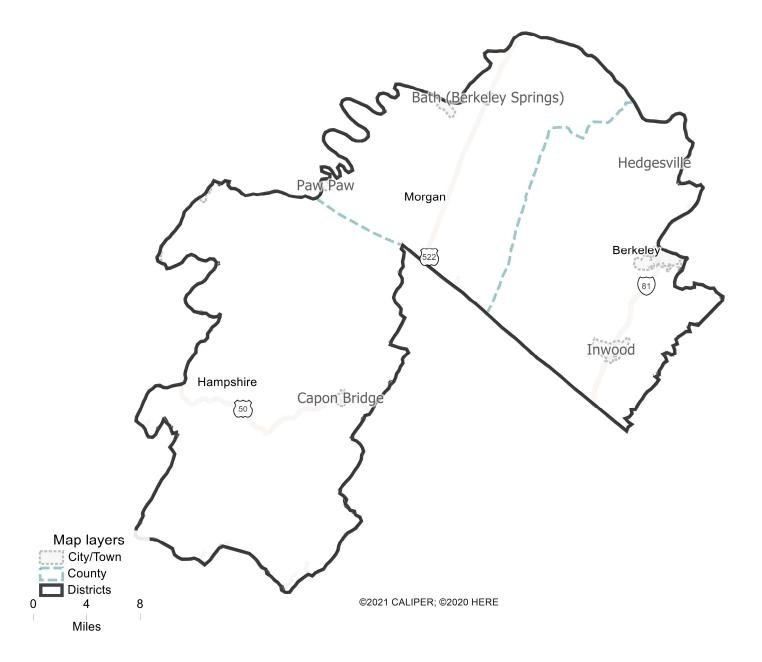
©2021 CALIPER; ©2020 HERE

District: 14

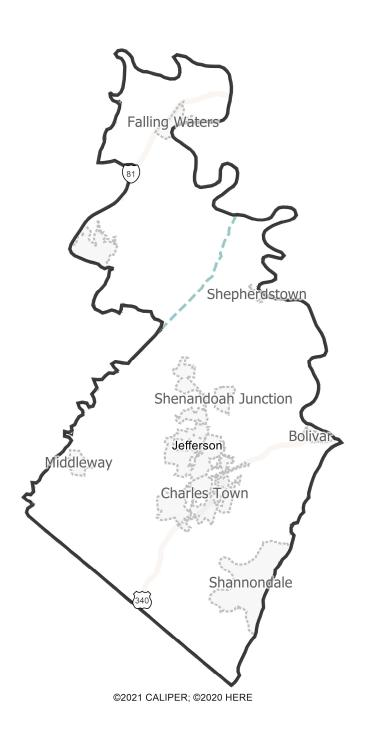


Field	Value
District	14
Population	109836
Deviation	4,323
% Deviation	4.1%

District: 15



Field	Value
District	15
Population	104048
Deviation	-1,465
% Deviation	-1.39%



Field	Value
District	16
Population	107477
Deviation	1,964
% Deviation	1.86%

Map layers
City/Town
County
Districts
0 3 6
Miles

District: 17

Value	Field
17	District
102617	Population
-2,896	Deviation
-2.74%	% Deviation



©2021 CALIPER; ©2020 HERE

